

Spatialization of ECOS method at micro-basin level in rural development-oriented ecotourism planning

Kiper T.1, Uzun O.2* and Ateş O.3

¹Tekirdag Namık Kemal University, Faculty of Fine Arts, Design and Architect, Tekirdag, Turkey

²Düzce University, Faculty of Forestry, Düzce, Turkey

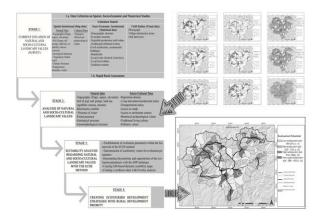
³Kırklareli University, Faculty of Architect, Kırklareli, Turkey

Received: 20/12/2021, Accepted: 25/02/2022, Available online: 28/02/2022

*to whom all correspondence should be addressed: e-mail: oguzates@klu.edu.tr

https://doi.org/10.30955/gnj.004235

Graphical abstract



Abstract

This research discusses the prediction that "within the framework of the principles of sustainable development; in regions deemed suitable for ecotourism activities, spatial planning is required, which includes a 'spatial sensitivity', 'participatory understanding' and 'holistic use". Within the framework of the hypothesis developed; new method approach was developed for Kofçaz/Kırklareli sample, located in northwest Turkey, that could be incorporated into future ecotourism policies and plans with ECOS and AHP Method, which can be adapted to the space on a micro-basin basis. During the inventory phase of the study and determination of the current situation, a database was created in the GIS environment on the basis of 145 micro-basins determined by the philosophy of the basin and sub-basin of the data on natural and cultural landscape elements. 6 basic criteria, 23 evaluation factors and 73 sub-evaluation criteria were determined with ECOS method developed in the light of RRA Technique and literature findings to be applied in the field. To determine the priority values and ranking of the main and lower criteria, weight scores related to evaluation criteria were determined from 12 individuals via the AHP technique. Conformity values and conformity

coefficients for the specified basic and sub-criteria were analyzed at 145 micro basin levels and thematic maps were created. With overlay analysis, synthesis pad was created, appropriate areas for ecotourism were determined, and ecotourism management strategies focused on rural development were developed. These results can be integrated into basin-scale spatial planning that stands out both nationally and internationally.

Keywords: Ecotourism, ECOS, Kırklareli.

1. Introduction

Rural areas are complex structures with limited relations with urban centers, that show diverse income distribution, limited access to services, basic features such as history, natural, local values, climate, as well as the development of settlement models linked to areas connected to natural structure and where cultural interaction occurs (Ortiz-Guerrero, 2013). At this point; supranational institutions such as the World Bank (WB), the United Nations (UN), the Organization for Economic Development and Cooperation (OECD) and the European Union (EU) have developed approaches to rural development. The World Bank (WB) promotes sustainable and attractiveness of rural areas, harmonization of economic. social. cultural, environmental technological changes, poverty reduction within the framework of the United Nations Development Goals; OECD aims at developing economic growth linked to agricultural production, as well as the development of competitiveness based on various sectors such as tourism, manufacturing, information and infrastructure; on the other hand, the European Union promotes quality of life and diversification of the rural economy in rural areas (Gülçubuk et al., 2016; Çelik, 2006; Yenigül, 2017).

Likewise, with the change in their understanding of rural development; tourism has been a solution in the focus of development, and especially it is aimed to improve ecotourism as a priority. As a matter of fact, in the report

titled "Strategy for Rural Europe" prepared by ECOVAST; tourism is envisaged in the revival of rural economies (ÇEKÜL, 2012). By the United Nations; 2002 was declared as "International Year of Ecotourism," and 2017 was declared as "Sustainable Tourism Year for Development". So much so that ecotourism contributes to the economic improvement of the local community with a focus on protecting natural resources, local identity and cultural values (Ashok et al., 2017; Kiper, 2012; Gigović et al., 2016; TIES, 2015). However, as Roger and Bhatta (2013) indicated; "In the effectiveness of ecotourism in sustainable development, it is important how it is planned, implemented and managed". Sustainable development is based on a viable economy, responsible governance, social cohesion and ecological integrity (Alexander and Whitehouse, 2004; Cheia, 2013). Ecotourism has also been cited by many researchers as a tool for achieving sustainable development (Li, 2004; Telfer and Sharpley, 2008; Tran and Walter in 2013; Moeljad, 2015; Safarabadi, 2016; Seifi and Janbaz Ghobad, 2017).

In the study; on the basis of the development of a new methodology that can be included in ecotourism plans in rural areas; answers to the questions such as "What should tourism development be spatially like in areas preceded as ecotourism development areas in high scale plan decisions?" and "What should be the prediction of development-first ecotourism strategies?" were searched. In this direction, in the case of the Forties/Kofçaz micro basins in northwestern Turkey, it is aimed to plan a sustainable, economically viable and socially acceptable

ecotourism based on development-first local identity values and to develop management strategies.

2. Materials and methods

2.1. Materials

In the selection of the main material of the study, subbasins and micro-basins within each sub-basin were taken into account, taking into account natural thresholds rather than administrative boundaries. However, in many ecology-based spatial planning studies, it is stated that the basin and micro basin scale should be used effectively for rural and urban areas (Forman, 1995; Jones *et al.*, 1997; Uzun *et al.*, 2015; Kiper *et al.*, 2017; Yüksel *et al.*, 2020). In this context; the study was based on the Kofçaz/Kırklareli micro-basins and on 145 micro basins in the processing, evaluation and analysis of data within the framework of the method process. While creating micro-basins; based on the sub-basins used by DSI; micro-basins within subbasins were determined based on water separation lines and leveling curved maps (Figure 1 and Table 1).

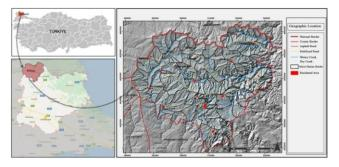


Figure 1. Location of study area.

Table 1. Coding studies of Meriç and Marmara main basin micro-basins

Turkey main watershed	Turkey main watershed code	Subwater no	Subwater code	Micro-basins code	Micro-basins count
Meriç	01	30	130	130001-130086	86
Marmara	02	50	250	225001-225059	59
				Total	145

The working field of the study is located in the Thrace part of the Marmara Region at the foot of the Yildiz (Istranca) Mountains in northwestern Turkey. Kofçaz District was defined as the "rural center" and considered as the area where agro-ecotourism would be developed and was included in the "eco-agro tourism corridor" (Anonymous, 2009; Anonymous, 2014).

2.2. Methods

When the studies on the planning of ecotourism areas are analyzed, it is seen that methods like, Recreation Opportunities Spectrum (ROS), Water Recreation Opportunity Spectrum (WROS), Water and Land Recreation Opportunity Spectrum (WALROS), Tourism Sectorization Opportunity Spectrum (TSOS) and Forest Recreation Opportunity Spectrum (FROS) have been used. In this study, ECOS method created by combining and adapting Recreation Opportunities Spectrum (ROS) and Tourism Opportunities Spectrum (TOS) approaches was used. ECOS method in the study includes a technically usable, environmentally sustainable, socially acceptable,

economically viable approach that supports local resource values (spatial sensitivity), takes into account the opinions and expectations of relevant stakeholders (participatory approach), where land and office work is carried out together, information-based, natural and cultural data are processed, stored and queried through GIS (based on the data information system). ECOS Method was used in the conformity analysis phase by detailing the evaluation criteria created by making various changes and adaptations in the field of study in Arc GIS environment at the lower-basin and micro-basin level. The general method was carried out in 4 basic stages (Figure 2).

Stage I: This stage is at the core of the approach that "supports local resource values". This section is supported in 2 subdivisions (Table 2).

Stage II: Developed based on office and field studies, this stage was conducted based on thematic maps based on GIS (Table 3).

Stage III: ECOS method was used to demonstrate the potential of ecotourism and to determine the priority

areas for ecotourism. ECOS method is an important tool in determining resource values and ecotourism opportunities for ecotourism and determining relative priorities for ecotourism activities and contributes to ecotourism planning and management (Boyd and Butler, 1996; Fagence, 2001; Neth, 2008; Ajlaoni, 2011). According to With (2011), ECOS is a tool for the analysis of ecotourism-prior development and is crucial for developing environmentally and socio-economically sustainable ecotourism strategies (Poyyamoli, 2018). The ECOS method was first used by Boyd and Butler in 1996.

Within the framework of the ECOS method, 8 basic criteria ((1) accessibility, (2) the relationship of ecotourism with other sources, (3) regional attractiveness, (4) touristic infrastructure, (5) the ability and knowledge of ecotourists, (6) the level of social interaction, (7) the impact of visitors on the source of ecotourism and the management style developed for the long-term protection of the area) used by Boyd and Butler (1996) were then developed by applying various changes and adaptations, and these criteria were evaluated in various forms (Table 4).

 Table 2. 2-step method that supports local resource values

1. Chapter	2. Chapter
Current due diligence based on spatial, socio-economic criteria and field trips	Rapid Rural Assessment
Subject (Rural development, rural planning, ecotourism development, rural landscape planning, ecotourism planning, ECOS method, etc.) and literature (thesis, article, report) studies on the field were examined.	This section constitutes the essence of the participatory approach that "takes into account the opinions and expectations of the relevant stakeholders" within the framework of the method. It is the stage at which the current situation is determined and the answer to the question of "Where" is determined.
Prepared by the relevant institutions and organizations; spatial and socio-economic plans, reports, printed and/or numerical maps, statistical data were provided at the upper scale.	RRA was carried out with 12 people consisting of local institution representatives.
Village information forms and Rapid Rural Assessment forms were prepared.	
Visual materials were provided with land works and interviews were held with local people and local authorities.	

Table 3. Processes carried out within the scope of the current situation analysis and related data sources

	Natural Data							
	Source	The data obtained						
	General Command of Mapping 1/25.000 scale digital map	Elevation groups (m), Slope (%),						
	General Directorate of Rural Services 1/25.000 scale digital	Large soil groups, landuse capability classes,						
	soil map	erosion						
	Climate data of the General Directorate of Meteorology	Bioclimatic comfort						
	Ministry of Agriculture and Forestry Kırklareli Forestry	Forest stand canopy cover						
	Directorate Forest Management Plan							
Office studies	Culturel Data							
Office studies	Population data	Population distribution, population density						
	Kırklareli Provincial General Directorate of Agriculture and							
	Forestry							
	Kofçaz District Directorate of Agriculture and Forestry	Agricultural and animal production						
	General Command of Mapping 1/25.000 scale digital map	Transportation status, access to road, access to residential areas						
		Historical and archeological structures, tourist						
	Kırklareli Culture and Tourism Directorate	infrastructure facilities, socio-cultural values, local						
		architecture						
	Data Usage Type: Field observations, interviews with local p	eople, interviews with central and local government						
	representatives							
Field studies	Hydrology, landform	s, vegetation						
	Historical background of the village (foundation year, ethnicity, etc.), livelihoods, infrastructure situation							
	Public perspective on ecotourism							

Making use of 18 different studies regarding the EKOS method used in the study (Boyd and Butler, 1996; Topay, 2003; Bi, 2005, Khalid *et al.* 2010; Khalid, Nasır and Ahmad, 2010; Jurowski, 2010; Açıksöz *et al.* 2010; Uzun *et al.* 2010; Türker, 2013; Yassera and Sharma, 2014; Gültekin, 2014; Uzun *et al.*, 2015; Kiper *et al.*, 2015; Salıcı 2018; Kabataş, 2020;), 6 basic criteria, 23 evaluation

factors and 73 sub-evaluation criteria were determined in the field of research (Table 5).

The high number of criteria and basic criteria evaluated and the fact that they are varied has increased the sensitivity of the ecotourism study. The 4-point Likert scale (4: Very high, 3: High, 2: Medium, 1: Low) was used

for the numerical expression of the conformity values of the criteria and sub-criteria. Studies by Türker (2013) and Görmüş (2017) were referred in the scoring.

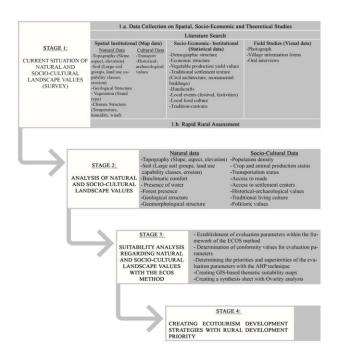


Figure 2. Flowchart of the study method.

With AHP Technique, weight scores of evaluation parameters regarding importance and priorities were determined. In the AHP process; firstly, a total of 12 people were selected from among the professions related

to the subject of the study (Landscape architect, Urban Regional Planner, Forest Engineer, Geographer); after a hierarchical diagram was defined with criteria and subcriteria, comparison matrices were prepared to indicate the relative importance or effect of a factor. After a hierarchical diagram was defined with criteria and subcriteria, comparison matrices were prepared to indicate the relative importance or effect of a factor (Table 6).

The forms regarding the evaluation criteria expected to be evaluated were sent to the experts via e-mail. A total of 6 evaluations were made in which the experts evaluated the main topics and rated the factors under the main heading. The scores received were evaluated with the help of Expert Choice program. Samples with a coefficient of consistency less than 0.1 were evaluated, and a total of 8 evaluations were obtained. These 8 evaluations of 8 specialists were collected with arithmetic mean, and the factor coefficient was obtained (100 criteria of the factor coefficients were evaluated) and the factors were obtained by sharing them to the analyses to which they belong. The specified factor scores were entered into the database in ArcGis program (Table 7).

After all the values were processed and the relevant maps were created, the synthesis pad was created with Overlay Analysis (Mc Harg, 1969). In the synthesis map where all the studies are combined, priority areas for ecotourism are determined for Kofçaz.

Evaluation criteria	Neth (2008)	Açıksöz et al. (2010)-	Uzun et al. (2010)	Türker (2013)	Hardy et al. (2014)	Rahman (2014)	Kiper et al. (2015)	Cengiz et al. (2016)	Salıcı (2018)	Rudianto et al. (2019)	Alam (2019)	Meydan (2020)	Fattah et al.2021	Kabataş (2020)	Yiğit (2020)
Accessibility	Х			Х	Х	Χ	Х		Х	Х	Х		Х	Х	Х
Level of responding to distinct ecotourism activities	Х				Х	Χ			Х	Х					
Attractions in a region	Х				Х	Χ				Х	Х				
Available tourism infrastructure	Х			Х			Χ		Χ	Х	Х		Χ	Χ	х
Level of user skill and knowledge required	х				х				х		х		х		
The correlation between ecotourism and other sources					х	Х	х		х	х	х		х		
Effects of visitors to ecotourism source													Х		
Type of management needed to ensure the viability of areas on along-term basis	х			х						Х					
Source diversity of the focus									Х						х
Available tourism superstructure				Х			Х		Х					Х	Х
Sociocultural structure		х	х	Х			х	Х						Х	х
Economic structure		х	х	Х				Х						х	Х
Bio-physical structure		Х	Х					Х			Х				
Source diversity of the naturel							Х		Х					Х	
Visual attractiveness									Х						
Protected ecosystem elements									Х						

Table 4. Evaluation criteria based on the ECOS method

	ECOS EVALUATION C	RITERIA AND SUB-UNITS		SCORE* (1-		
		1 Access to roads a	nd volume situation			
	Micro-basin where the mainland passes 1.1 Access to roads					
	1.1 Access	s to roads	Micro-basin where stablized roads	2		
			0-400m/km2	1		
	1.2 Access density to	Poad rato (longth) nor	· · · · · · · · · · · · · · · · · · ·	2		
_	1.2 Access density to roads	Road rate (length) per km2 in micro-basin	400-800m/km2			
	TOdus	KIIIZ III IIIICI U-DASIII	800-1200m/km2	3 4		
	1200m >km2 2. Access to Settlements					
		2.710003310	Tertiary micro-basin in contact	4		
			with settlement	7		
			Secondary micro-basin in	3		
			contact with settlement	3		
			Primary micro-basin in contact	2		
	2.1 Access from micro	-basin to settlements	with settlement	2		
1. ACCESSIBILITY			Quaternary micro-basin in	1		
			contact with settlement	1		
			3. Access to Ecotourism			
			Resources	4		
	2.4.4	hasta ta assaultanal	0-5000 m	4		
	3.1 Access from micro		5001-10000 m	3		
	activit	:y (m)	10001-15.000 m	2		
			15.001 m>	1		
			0-1000 m access to watery	4		
			streams			
			1000-2000 m access to watery	3		
	3.2 Access from micro-b		streams			
	(n	1)	2000-5000 m access to watery	2		
			streams 5000 > m access to watery			
		1				
		4 8: 1:	streams			
			tic Comfort	4		
		igh bioclimatic comfort va		4		
	4.2 IVIOC	lerate bioclimatic comfort	· · · · · · · · · · · · · · · · · · ·	3		
		5. Variety of Topo	•			
			ith 4 diff. height groups	3		
	5.1 Height Group		-basin with 3 diff. height groups			
	Variety		ith 2 diff. height groups	2		
			with single group height	1		
			the average slope is % 0-18	4		
	5.2Average slope (%)		the average slope is % 18-30	3		
			e the average slope is % 30>	2		
2. LANDSCAPE NATURAL			east, southwest aspect	4		
ATTRACTION VALUES	5.3 Aspect Density		st, straight aspect	3		
	,		t, northeast aspect	2		
			orth aspect	1		
		6. Forest				
			% 10> closed microbasin with	4		
			space			
			% 11-40 loose covered	3		
	6.1 Forest stand	d canopy cover	microbasin			
			%41-70 mid covered	2		
			microbasin	1		
	%71-100 covered microbasin					
		7. Water				

		%50-75 stream density	3					
		%25-50 stream density	2					
		%0-25 stream density	1					
	8.9	Soil						
		Low or no erosion	4					
	O. 1. Functions in maleura basely	Moderate erosion	3					
	8.1 Erosion in microbasin	Severe erosion	2					
		Very severe erosion	1					
		I., II , VII. Class LLC.	4					
		III, VI. class LLLC	3					
	8.2 Landuse capability classes in microbasins	IV. and V. class LLC	2					
		VIII. classs LLC	1					
	9. Folkloric Values (Traditional food, handicr	afts and festival, celebration, ceremon	y etc.)					
•	•	Micro-basin with 3 folkloric	4					
		value	-					
		Micro-basin with 2 folkloric	3					
	9.1 Availability of folkloric values in micro-basins	value	3					
		Micro-basin with 1 folkloric	2					
		value	_					
•	10 Historical Arch	naeological Values						
	TO. HIStorical ALC	4 and more historical	4					
			4					
		archaeological values	3					
3. LANDSCAPE CULTURAL	10.1 Accessibility to historical archaeological	3 historical archaeological	3					
	10.1 Accessibility to historical archaeological	values	2					
ATTRACTION VALUES -	values in micro-basins	2 historical archaeological	2					
		values						
		1 historical archaeological	1					
		values						
	11. Local Architectural Structures							
		Micro-basin with local	4					
	11.1 Micro-basins with local architectural	architecture						
	structures	Microbasin without local						
		architecture						
	12. Traditional Life Culture							
	12.1 Diversity of traditional life culture in micro-	Micro-basin with a traditional	4					
	basins	life culture						
	13. Agriculturel F	Production Status						
		4001> da cultivation area	4					
	13.1 Density of plant production planting area in	2001-4000 da cultivation area	3					
	micro-basins	1001-2000 da cultivation area	2					
1. ECONOMIC STRUCTURE		100-1000 da cultivation area	1					
DIVERSITY	14. Animal Pro	duction Status						
•		3501 > animals	4					
	14.1 The total amount of cattle and ovine in	2001-3500 animals	3					
	micro-basins	1001-2000 animals	2					
		300-1000 animals	1					
	15 Availability of Drinking Water	, Electricity, Communication Tools	тт					
	13. Availability of Diffiking Water,	Availability of infastructure	4					
			3					
5. TOURISTIC		Availability of other	3					
INFRASTRUCTURE	15.1 Presence of drinking water, electricity,	infrastructure elements that						
OPPORTUNITIES	communication tools in micro-basins	the internet and mobile phone						
-		signal cannot reach						
		Microbasin without	1					
		ınfastructure						
	16. Populat	ion Density						
. LEVEL OF ORGANIZATION		1,24-1,84 popu./km2	4					
	16.1 Population density per sqm in micro-basins	0,63-1,23 popu./km2	3					
AND SOCIAL INTERACTION		0,01-0,62 popu./km2	2					
		, , , , , , , , , , , , , , , , , , ,						

47.4 Union companding containing unions beside	Union cooperative	4
17.1 Union-cooperative containing micro-basins	Non-union cooperative	1
18. Perception	of Ecotourism	
18.1 Locals' view of ecotourism	Positive	4

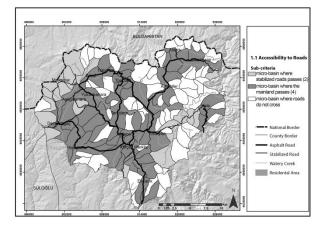
^{*}Scores are given in accordance with the literature review on the subject.

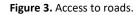
Table 6. Analytical Hierarchy Process (AHP) Value Scale (Saaty, 2008)

Value scale (n)	Definition			
1	Both elements are equally important			
3	One element is slightly more important than the other			
5	One element is more important than the other			
7	One element is far more important than the othe			
9	One element is absolutely more important than the other			
2,4,6,8	2,4,6,8 The mean between two adjacent value consideration			

Table 7. Determination of the relative criterion weight

	Urban and Regional Planning	Urban and Regional Planning	Geography	Landscape Architect	Landscape Architect	Forest Engineer	Urban and Regional Planning	Landscape Architect	Fctor coefficients out of 1	Factor coefficients out of 100
Accessibility to Roads	0.154	0.031	0.059	0.043	0.004	0.015	0.019	0.006	0.041	4,1
Accessibility to Residential Areas	0.154	0.031	0.044	0.043	0.021	0.015	0.022	0.014	0.043	4,3
Access to Ecotourism Resources	0.154	0.031	0.197	0.043	0.021	0.015	0.004	0.034	0.062	6,2
Bioclimatic comfort	0.01	0.076	0.062	0.025	0.083	0.011	0.062	0.083	0.052	5,2
Variety of Topographic Structures	0.061	0.039	0.036	0.072	0.169	0.046	0.216	0.17	0.101	10,1
Aspect	0.025	0.032	0.005	0.021	0.021	0.026	0.05	0.03	0.026	2,6
Forest Presence	0.055	0.064	0.011	0.138	0.119	0.2	0.089	0.102	0.097	9,7
Water Presence	0.055	0.064	0.016	0.138	0.066	0.2	0.078	0.102	0.090	9
Soil Characteristics	0.025	0.022	0.01	0.02	0.029	0.067	0.018	0.016	0.026	2,6
Folkloric Values	0.02	0.076	0.062	0.113	0.042	0.071	0.011	0.05	0.056	5,6
Historical- archeological Structures	0.061	0.076	0.055	0.113	0.163	0.071	0.11	0.109	0.095	9,5
Local Architecture	0.061	0.076	0.032	0.113	0.047	0.071	0.051	0.028	0.060	6
Traditional Life Culture	0.02	0.076	0.059	0.038	0.047	0.071	0.023	0.036	0.046	4,6
Agricultural Production Status	0.023	0.066	0.031	0.014	0.039	0.044	0.056	0.057	0.041	4,1
Animal Production Status	0.005	0.066	0.062	0.014	0.039	0.044	0.056	0.057	0.043	4,3
Availability of Drinking Water,	0.061	0.057	0.075	0.025	0.042	0.010	0.067	0.016	0.045	4,5
Electricity, Communication Tools	0.061	0.057	0.075	0.025	0.042	0.018	0.067	0.016	0.045	1,5
Population Density	0.008	0.013	0.03	0.003	0.004	0.013	0.007	0.042	0.015	2,9
Level of Organization	0.023	0.048	0.055	0.013	0.014	0.005	0.043	0.029	0.029	3,2
Perception of Ecotourism	0.023	0.057	0.1	0.013	0.028	0.001	0.017	0.02	0.032	3,2





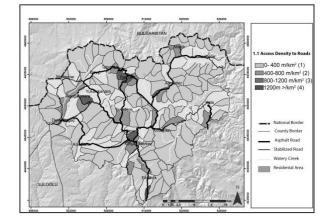


Figure 4. Access density to roads.

Stage IV: At this stage, various strategies based on protection, planning, development and management have produced for rural development-oriented ecotourism. In the development of relevant strategies, top scale plans and documents (Anonymous, 2007; 2013; 2014; 2018a; 2018b; 2019a; 2019b; 2020) and studies by Crisman et al. (2009), Kiper et al. (2015) and Kiper (2017) were effective. Strategy and objectives, taking into account the economic, ecological advantages of the workplace and the rapid rural evaluation method, which addresses the expectations of stakeholders, it was ensured that rural settlements were capable of maintaining and improving their original character.

Results and discussion

Taking into account the factors, sub-units and evaluation criteria selected within the framework of ECOS method, analysis was made and thematic maps were created in the GIS environment using Arc GIS 10.2 software and accordingly 3D Analyst and Spatial Analyst modules. The evaluations of the analyses are presented below.

Accessibility refers to accessing the objectives and are the main indicators of location and distance. Within the scope of the study and the ECOS method, 18 criteria based on 3 basic, 5 sub-criteria and sub-criteria were evaluated and mapped in the GIS environment (Table 8, Figures 3–7).

Natural Landscape Charms of Ecotourism Source: Ecological resource is the main source of tourism for ecotourism and is an important value that increases the attractiveness of tourism (Mai and Smith, 2015; Choi et al., 2021). Within the scope of the study and ECOS method, 5 basic and 29 sub-criteria were evaluated under this heading and mapped in the GIS environment (Table 9).

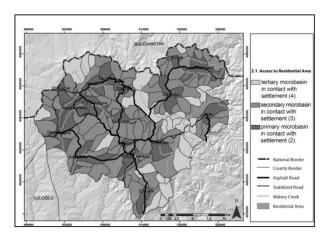


Figure 5. Access from micro-basin to settlements.

Topographic structure diversity; three main criteria and 11 sub-criteria were covered as groups of height, slope, and exposure. This creates interesting possibilities for ecotourism (Figures 8 and 9).

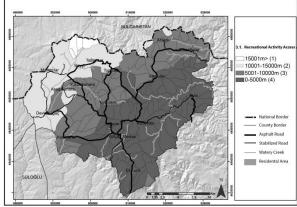


Figure 6. Access from micro-basin to recreational activity (m).

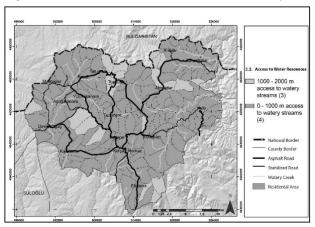


Figure 7. Access from micro-basin to water resources (m).

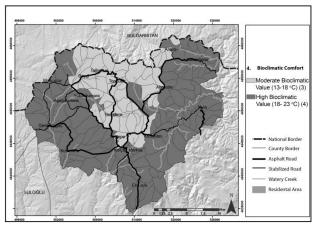


Figure 8. Bioclimatic comfort

Criteria	Source	Number of Optimal microcatchments	Number of available microcatchments	Figure number
1.1 Access to roads		65		Figure 3
1.2 Access density to roads	Jones <i>et al.,</i> 1997; Uzun <i>et al.,</i> 2015	4	15	Figure 4
2.1 Access from micro-basin to settlements		26	80	Figure 5

Table 8. Accessibility criteria analysis results

3.1 Access from micro-basin to		80	49	Figure 6
recreational activity (m)				
3.2 Access from micro-basin to	Kiper <i>et al.</i> , 2015	125	20	Figure 7
water resources (m)				

Table 9. Natural criteria analysis results

Criteria	Source	Number of Optimal microcatchments	Number of available microcatchments	Figure number
4.1 Bioclimatic comfort	Javan and Malazadeh, 2013; Ramazani Gourbi, 2010; Gourabı and Palıc, 2012	90	55	Figure 8
5.1 Height group variety		37		Figure 9
5.2 Average slope (%)	Topay, 2003	145		Figure 10
5.3 Aspect density		58	27	Figure 11
6.1 Forest stand canopy cover		85		Figure 12
7.1 Stream density in forest areas in microbasins	Jones <i>et al.</i> , 1997; Uzun <i>et al.</i> , 2015	27	47	Figure 13
8.1 Erosion in micro-basin	Uzun <i>et al.,</i> 2015	45		Figure 14
8.2 Landuse capability classes in micro-basins	Anonymous, 2017	15	108	Figure 15

 Table 10. Culturel landscape attractiveness criteria analysis results

Criterion	Resource	Evaluation and Figure no.	
		While the micro-basin in which Kocayazi is	
		located was determined as the most	
9.1 Availability of folkloric values in micro-		suitable, Kofçaz center, Kula, Ahmetler,	
basins	Gültekin, 2014	Elmacik, Aşağıkanara and micro-basins	
		were determined as suitable micro-basins	
		(Figure 16)	
10.1 Accessibility to historical		The micro-basins where Devletliağaç,	
		Taştepe, Kocayazı, Ahmetler, Ahlatlı,	
		Karaabalar, Malkoçlar, Aşağıkanara,	
archaeological values in micro-basins		Yukarıkanara, Taştepe, Tatlıpınar Kofçaz	
archaeological values in filicio basins		centers are located were determined as	
		the most suitable and appropriate ones	
		(Figure 17).	
		Micro-basins where Kocayazı, Kula,	
11.1 Micro-basins with local architectural		Ahmetler, Karaabalar, Ahlatlı, Topçular,	
structures		Beyci, Malkoçlar and Elmacık settlements	
		are located received the most suitable	
		value in terms of ecotourism (Figure 18).	
		Micro-basins containing 16 rural	
12.1 Diversity of traditional life culture in micro-basins		settlements where Amuca, Gacal, Pomak	
		and Bosniak culture are located were	
		determined as most suitable for	
		ecotourism activities (Figure 19)	

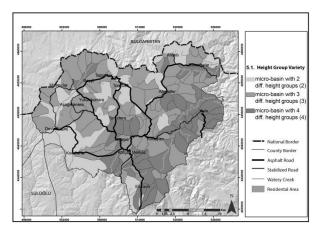


Figure 9. Height group variety

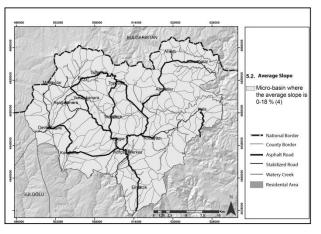


Figure 10. Average slope

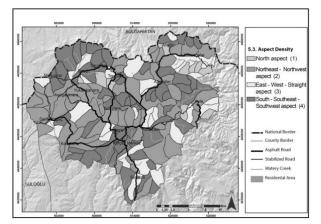


Figure 11. Aspect density

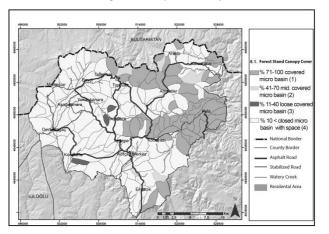


Figure 12. Forest stand canopy cover.

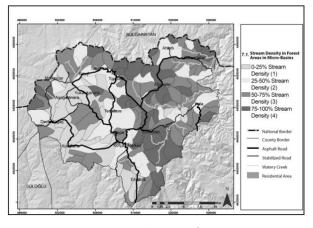


Figure 13. Stream density in forest areas.

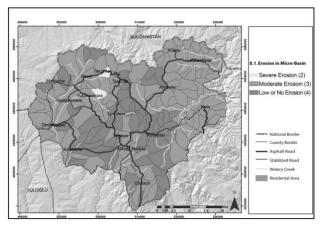


Figure 14. Erosion in microbasin.

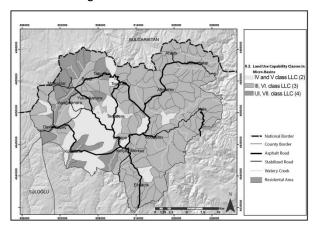


Figure 15. Landuse capability classes.

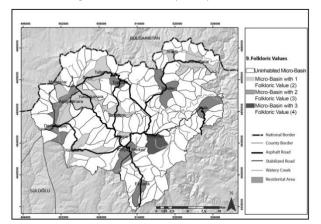


Figure 16. Availability of folkloric values in micro-basins.

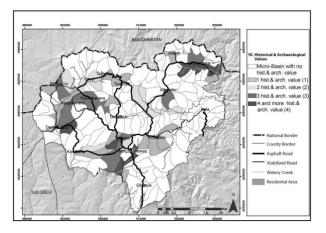


Figure 17. Accessibility to historical archaeological values in micro-basins.

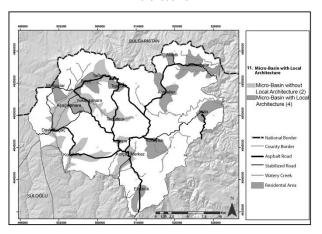


Figure 18. Micro-basins with local architectural structures.

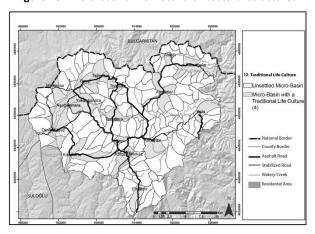


Figure 19. Diversity of traditional life culture in micro-basins.

Cultural Landscape Attractiveness Values of Ecotourism Source: Cultural landscape attractiveness is effective in settlement formation, development of economic structure and shaping of landscape identity (Bahçe, 2009; Erdem, 2012). Within the scope of the study; 4 basic and 7 sub-criteria were evaluated under this title, and mapped in a GIS environment (Table 10; Figures 16–19).

Economic structure diversity: Economic structure forms are the local characteristics of the relevant region and are an important resource value for ecotourism activities. In the study; 2 sub-criteria and 8 parameters related to the diversity of economic structure were discussed (Table 11).

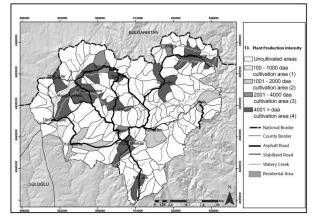


Figure 20. Density of plant production planting area in microbasins.

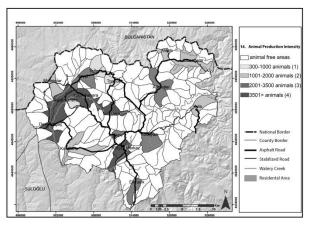


Figure 21. The total amount of cattle and ovine in micro-basins.

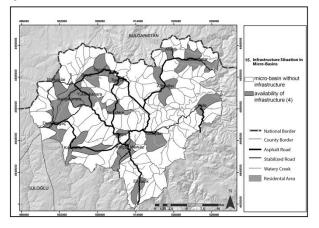


Figure 22. Presence of drinking water, electricity, communication tools in micro-basins.

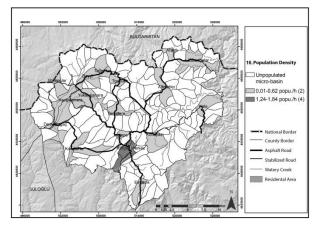


Figure 23. Population density per sqm in micro-basins.

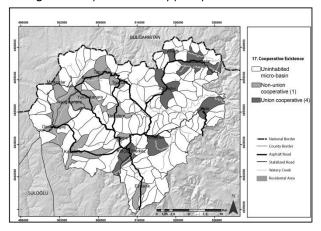


Figure 24. Union-cooperative containing micro-basins.

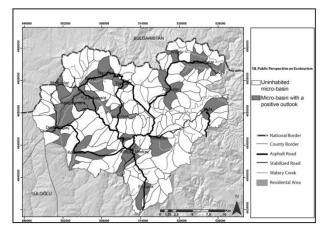


Figure 25. Locals' view of ecotourism.

Status of tourist infrastructure facilities: While infrastructure opportunities in an area where ecotourism development is envisaged are affecting the demand for the region, they are important for increasing accessibility to ecotourism opportunities and continuity of ecotourism (Goeldner and Ritchie, 2002) (Table 11).

Level of organization and social interaction of ecotourism source: In the study; 3 sub-criteria and 6 parameters based on sub-criteria were discussed under this heading (Table 11). All three criteria were values that influence and influence ecotourism.

Table 11. Cultural landscape attractiveness values, economic structure, touristic infrastructure opportunities, level of organization and social interaction criteria of ecotourism source

Criterion	Resource	Evaluation and Figure no.	
Citterion	nesource		
		While the settlements of Kofçaz-Center,	
	0 11 17 11 1 1000 0 0000	Elmacık, Ahmetler, Aşağıkanara,	
13.1 Density of plant production planting	Çevik and Tekinel, 1998; Sanır, 2000; Zaman, 2010; Arıbaş, 2010; Tekeli, 2016	Yukarıkanara, Malkoçlar, Terzidere and	
area in micro-basins		Karaabalar received 4 points, the micro-	
		basins of Ahlatlı, Tatlıpinar and Taştepe	
		settlements received 3 points (Figure 20).	
		The settlements of Aşağıkanara,	
		Yukarıkanara, Devletliağaç, Terzidere and	
14.1 The total amount of cattle and ovine	Çevik and Tekinel, 1998; Sanır, 2000;	Kofçaz-centeri received 4 points, while the	
in micro-basins	Zaman, 2010; Arıbaş, 2010	micro-basins of Ahmetler, Kocayazi, Beyci,	
		Elmacik and Taştepe received 3 points.	
		(Figure 21).	
15.1 Presence of drinking water,	Neth, 2008; Türker, 2013; Gültekin, 2014;		
electricity, communication tools in micro-	Kiper et al., 2015; Salıcı, 2018; Rudianto et	All micro-basins with rural settlements received a score of 4 points (Figure 22).	
basins	al., 2019; Alam, 2019; Kabataş, 2020; Yiğit,		
503113	2020		
16.1 Population density per sqm in micro- Şahin, 2009; Tümertekin and Özgüç, 2015).		Micro-basins in Kofçaz central settlement	
basins	Şanın, 2009, Turnertekin and Ozguç, 2015).	received a value of 4 points (Figure 23).	
17.1 Union-cooperative containingmicro-	Anonymous, 2018a	The micro-basins of Kofçaz center, Ahlatlı,	
basins		Karaabalar, Ahmetler, Kocayazi and Kula	
กจรแร		received a score of 4 points (Figure 24).	
		All micro-basins with rural settlements in	
18.1 Locals' view of ecotourism		Kofçaz received a score of 4 points (Figure	
		25).	

4. Conclusions

Within the framework of ECOS method developed in the study, the criteria determined within the framework of the 145 micro-basins were applied to the conformity maps created by overlapping the potential field usage

map for ecotourism (Figure 26). In the preparation of ecotourism conformity maps of data layers, the conformity values of the criteria and the weight coefficients determined by AHP technique were based. Afterwards, the total scores for ecotourism compliance of each micro-basin in terms of 23 criteria were calculated

with the collection of points for each micro-basin. The sub-criterion scores obtained in the chart of the method were multiplied by the following weight coefficients obtained as a result of the AHP process, resulting in scores between 184 and 452 for 145 micro-basins. The difference in points is divided into 4 equal parts, sorted according to the value ranges and the number of micro-basins were determined (Table 11).

In addition, various strategies have been developed for the development of areas with less appropriate ecotourism opportunities in the field of study. Strategies were discussed under 6 basic headings aimed at improving ecotourism within the framework of "spatial", "participatory" and "sustainability" approaches. Related strategies; planning, promotion, entrepreneurship, education and cooperation-organization were shaped in line with the main themes (Table 12).

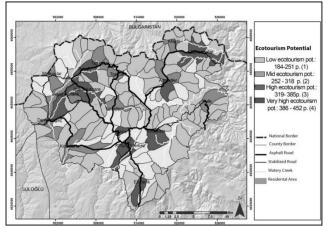


Figure 26. Ecotourism suitability of micro-basin.

ECOS method was used to determine ecotourism development areas within the scope of the study. The related method was developed by differentiating the content, criteria and scope from the ECOS method used in other similar studies. Likewise, in similar studies using ECOS method, evaluations were made based on surveys and expert opinions. Five innovative aspects of this study can be highlighted.

Table 12. Value range of ecotourism opportunity

Value range of ecotourism opportunity		Total
between 184-151	Low (Microcatchments less suitable for ecotourism)	89
between arası	Mid (Microcatchments mid suitable for ecotourism)	31
between 319-385	High (Microcatchments suitable for ecotourism)	15
between 386-452	Very High (Microcatchments very suitable for ecotourism)	10

Table 13. Ecotourism development strategies

Main theme	Strategy	Approach
Planning	Establishment of thematic development corridors for ecotourism	Spatial
	Establishment of thematic development zones for ecotourism	Environmental
Promotion	Creating an ecotourism image	Social, Economic
Promotion, Entrepreneurship	Diversification of economic activities specific to rural settlements within the framework of ecotourism activities	Participatory
Cooperation-Organization	Ensuring coordination and cooperation among stakeholders for ecotourism and improving organization opportunities	Social, Economic
Education	Leadership of local people in ecotourism and raising awareness for tourism	Social,
Entrepreneurship		Participatory

- In different studies, the potential of ecotourism determined at the level of settlements with ECOS method was realized at the level of micro-basins. The micro-basin-level GIS-based data set also contributes significantly to decision makers in managing the potential for that micro-basin and solving the problem of the micro-basin.
- In the study, the use of too many variables within the framework of 23 main and 73 sub-parameters, developed based on natural and cultural landscape attractiveness, accessibility, economic building attractiveness, level of organization with infrastructure possibilities and social interaction, has increased the sensitivity of the study. At the same time, it has ensured that ecological, economic, cultural and social criteria are evaluated together.
- In this study, the integration of bioclimatic comfort with ECOS method is also an innovative approach for recent studies.
- At the micro-basin level, based on space-based data, rapid rural evaluation techniques and participatory understanding of ecotourism strategies are constructed through spatialized data sets at the micro-basins level, making the relationship between space and decision processes concrete and applicable.
- Expert participation in determining the potential of ecotourism (AHP), local government and public opinions were reflected in the decisions in determining the strategy, and participation on different scales was reflected in the process.

As a result, spatialization of ECOS method at the microbasin level in rural development-oriented ecotourism planning and development of ecotourism management strategies with a participatory process can be effective when done with an interdisciplinary stakeholder group of different scales. The fact that the method approach put forward can be used especially in ecotourism planning on the scale of basins and sub-basins or in studies to be carried out at the provincial level, and that the method is constructed in accordance with universal data sets in different countries, suggests that the method approach put forward by the study can be easily used by experts and decision makers working on the subject at national and international level.

Acknowledgements

This study was supported by the The Scientific and Technological Research Council of Turkey Rapid Support Project No. 1200155

References

- Açiksöz S., Görmüş S., and Karadeniz N. (2010). Determination of ecotourism potential in national parks: Kure Mountains National Park, Kastamonu-Bartin, Turkey. *African Journal of Agricultural Research*, **5**(8) 589-599. https://doi.org/10.5897/AJAR09.735
- Ajlaoni N. (2011). Ecotourism and cultural landscape conservation. Faculty of Engineering at Birzeit University, Masters Thesis, Palestina. http://hdl.handle.net/20.500.11889/1675
- Alam M.F. (2019). Strategi pengembangan wisata mangrove dengan pendekatan ecotourism opportunity spectrum di kawasan wisata mangrove exotic mengare kabupaten gresik. Sarjana thesis, Universitas Brawijaya. http://repository.ub.ac.id/id/eprint/170887.
- Alexander S.E., and Whitehouse J.L. (2004). Challenges for balancing conservation and development through ecotourism: insights and implications from two Belizean Case Studies.In F.D. Pineda, C.A Brebbia ve M.Mugica, Sustainable tourism. Southampton: WIT press.
- Anonymous. (2007). Turkey's Tourism Strategy 2023 Action Plan. 2007. The Ministry of Culture and Tourism, Ankara. p. 60. ISBN 978-975-17-3281-1
- Anonymous. (2009). 1/100.000 scaled Thrace Subregion Ergene
 Basin Revision Environment Planning, Ministery of
 Environmental and Forest, p. 490.
- Anonymous. (2013). Tenth Development Plan (2014–2018). Ministry of Development, Ankara.
- Anonymous. (2014). Thrace Regional Plan (2014–2023). Trakya Development Agency, https://www.trakyaka.org.tr/upload/Domain/trakyaka/trakya_ka_rev.pdf.
- Anonymous. (2017). Regulation on the Protection and Use of Agricultural Lands. http://gis.nacse.org/rewab/docs/Regulati on_on_Utilization_Protection_of_Agricultural_Lands_2003_Tu.pdf.
- Anonymous. (2018a). Eleventh Development Plan (2019-2023) Rural Development Special Expertise Commission Report. Ministry of Development, p. 140, Ankara.
- Anonymous. (2018b). Eleventh Development Plan (2019-2023)

 Tourism Special Expertise Commission Report. Ministry of Development, p. 140, Ankara.

- Anonymous. (2019a). Eleventh Development Plan (2019-2023). Presidency of the Republic of Turkey presidency Strategy and Budget. p. 212, Ankara.
- Anonymous. (2019b). National Smart City Strategy and Action Plan (2020-2023). Ministry of Environment and Urbanisation, p. 658, Ankara.
- Anonymous. (2020). Turkey Spatial Strategy Plan Scoping Report.

 Ministry of Environment and Urbanisation, İstanbul
 Technical University, p.101, Ankara.
- Arıbaş K. (2010). Settlement in Turkey. (Edit: H.Yazıcı M.K. Koca), Turkey Geography and Geopolitics, Ankara: Pegem Publishing. ISSN:1304-0278
- Ashok S., Tewari H.R., Behera M.D., and Majumdar A. (2017).

 Development of ecotourism sustainability assessment framework employing Delphi, C&I and participatory methods: a case study of KBR, West Sikkim, India. *Tourism Management Perspectives*, **21**, 24–41. https://doi.org/10.1016/j.tmp.2016.10.005
- Bahçe A.S. (2009). Cultural (Heritage) tourism model in rural development. *Dumlupinar University Journal of Social Sciences*, **25**, 1–12.
- Bi Y.L. (2005). Operationalising the Ecotourism Opportunity Spectrum (ECOS): Case examples from China. University of Otago Department Tourism, Masters Thesis. http://hdl.handle.net/10523/1298
- Boyd S.W. and Butler R.W. (1996). Managing ecotourism: an opportunity spectrum approach. *Tourism Management*, **17**, 556-566. https://doi.org/10.1016/S0261-5177%2896%29000 76-3
- Crisman T.L., Takavakoglou V., Alexandridis T., Antonopoulos V. and Zalidis G. (2009). Rehabilitation of abandoned saltworks to maximize conservation, ecotourism and water treatment potential. *Global NEST Journal*, **11**(1), 24–31.
- Cengiz A.E., Ayhan C.K., and Timur U.P. (2016). Method for determination of the potential for ecotourism in the Canakkale Wars Gallipoli Historical Area Canakkale, Turkey. *Oxidation Communications*, **39**(1), 641–660.
- Cheia G. (2013). Ecotourism: definition and concepts. *Journal of Tourism*, **15**, 56–60. https://econpapers.repec.org/RePEc: scm:rdtusv:v:15:y:2013:i:15:p:56-60
- Choi Y.E., Oh C., and Chon J. (2021). Applying the resilience principles for sustainable ecotourism development: A case study of the Nakdong Estuary, South Korea. *Tourism Management*, **83**, 1–11. https://doi.org/10.1016/j.tourman. 2020.104237
- Collins M.G., Steiner F.R., and Rushman M.J. (2001). Landuse suitability analysis in the United States: historical development and promising technological achievements. *Environmental Management*, **28**(5), 611–621. https://doi.org/10.1007/s002670010247.
- Çekül. (2012). Thrace uniting power: nature, water, culture strategy plan culture priority regional roadmaps. https://www.cekulvakfi.org.tr/proje/2012-yol-haritalari.
- Çelik Z. (2006). Developing rural planning policies in Turkey.

 Dokuz Eylul University Institute of Science and Technology,
 Urban and Regional Planning, Department of City Planning.
 PhD Thesis, İzmir.
- Çevik B., and Tekinel O. (1998). Rural settlement technique. Adana: Çukurova University Publications.
- Erdem M. (2012). Evaluation matrix proposal for identification, preservation and development of landscape characteristics

of rural settlements. İstanbul Technical University Graduate School of Natural and Applied Sciences Department of Landscape Architecture Doctoral Thesis, İstanbul.

- Fagence M. (2001). Strategies for developing ecotourism in Pacific Island Countries: Presentation to UNESCAP/SPTO seminar on sustainable development of ecotourism in Pacific Island Countries. School of Geography, University of Queensland Suva, Fiji.
- Fattah M., Candra A.I., and Tiwi N., U. (2021). Analyzing the position value of Mangrove Bee Jay Bakau Resort, Indonesia. *Ecology, Environment and Conservation*, **27**, 367–371.
- Forman R.T.T. (1995). Land mosaics. The Ecology of Landscape and Region. Cambridge, UK: Cambridge University Press.
- Gigović L., Pamučar D., Lukić D., and Marković S. (2016). GIS-Fuzzy DEMATEL MCDA model for the evaluation of the sites for ecotourism development: A case study of "Dunavski ključ" region, Serbia. *Land Use Policy*, **58**(1), 348–365. http://dx.doi.org/10.1016/j.landusepol.2616.07.030.
- Goeldner R.C., and Ritchie J.R.B. (2002). Tourism: principles, practices, philosophie. Canada: John Wiley&Sons Inc., 9th edition, p.250.
- Gourabi B.R., and Palic M. (2012). Recognition of monthly human bioclimatic comfort with tourism climate index In Ramsar, South-West Of Caspian Sea, Iran. *AGD Landscape & Environment*, **6**(1), 1–14. https://ojs.lib.unideb.hu/landsenv/article/view/2288
- Görmüş S. (2017). Determining ecotourism circulation corridors using GIS in. Küre Mountains National Park, Turkey. *Current Trends in Science and Landscape Management*, 121-138.
- Gülçubuk B., Yıldırak N., Kızılaslan N., Özer D., Kan M., and Kepoğlu A. (2016). Rural Development Approaches and Changing Policy. http://www.zmo.org.tr/resimler/ ekler /e443d6819ae22b2 _ek . pdf.
- Gültekin P. (2014). Landscape planning and rural development focused with ecotourism in Ugursuyu and Aksu watersheds. Düzce University Graduate School of Natural and Applied Sciences Department of Landscape Architecture Doctoral Thesis, Düzce.
- Hardy A., Pearson L., Davidson P., and Kriwoken L. (2014). Social analysis of sustainable tourism development as a contributor to the economic development of Tasmania. National Environmental Research Programme, Landscapes and Policy Research, 161.
- Javan K., and Malazadeh W. (2013). Surveying the tourism climate of Urmia City using bioclimatic indicators, zagros quarterly. *Journal of Urban and Urban Planning*, **5**(16), 96–83. https://www.sid.ir/en/journal/ViewPaper.aspx?ID=384905.
- Jones K.B, Riitters K.H., Wickham J.D., Tankersley R.D., O'Neill R.V., Chaloud D.J., Smith E.R., and Neale A.C. (1997). An ecological assessment of the United States Mid-Atlantic Region: a landscape atlas". US Environmental Protection Agency. Report # EPA 620/R-95/003.
- Jurowski C. (2010). Nature and ecotourism experience classification schema. ICHRIE Summer Conference Proceedings, August 28–31, San Juan, Puerto Rico.
- Kabataş E. (2020). Determination of ecotourism potential in rural areas: Case of Kırklareli province Kofçaz district. Tekirdağ Namık Kemal University Graduate School of Natural and Applied Sciences Department of Landscape Architecture, Masters Thesis, Tekirdağ.

Khalid M.D., Nasır R.A.M., and Ahmad C.B. (2010). Recreation opportunity spectrum for ecotourism area At Rezab Hidupan Liar Fraser Hill Selangor. Research Management Institute (Rmı) Universiti Teknologi Mara, 43 p, Malezia.

- Khalid M., Hashim Z. Rahman A.A., and Aziz N.A. (2010). Ecotourism opportunity spectrum at sungai sedim recreational forest Area, Kedah. Center for Biodiversity and Sustainable, Universiti Teknologi Mara.
- Kiper T. (2012). Advances in Landscape Architecture, In. Özyavuz M. (Ed), Role of ecotourism in sustainable development. Rijeka, Crotia: IntechOpen Access Publisher.
- Kiper T., Uzun O., and Üstün Topal T. (2017). Rural Development oriented ecotourism planning on catchment basin scale: the case of Pabuçdere and Kazandere catchment basins. *Journal of Agricultural Science and Technology*, **19**, 293–305. http://jast.modares.ac.ir/article-23-454-en.html
- Kiper T., Uzun O., Özdemir G., and Üstün Topal T. (2015). Ecotourism planning for rural developmental purposes: the Kıyıköy Case. Tubitak Rapid Support Project No. 213O298 p.217. http://hdl.handle.net/123456789/3676.
- Li W. (2004). Environmental management indicators for ecotourism in China's nature reserves: a case study in Tianmushan nature reserve. *Tourism Management*, **25**, 559–564. https://doi.org/10.1016/j.tourman.2003.06.001.
- Mai T., and Smith C. (2015). Addressing the threats to tourism sustainability using systems thinking: a case study of Cat Ba Island, Vietnam. *Journal of Sustainable Tourism*, **23**(10) 1504–1528. https://doi.org/10.1080/09669582.2015.1045
- McHarg I.L. (1969). Design with Nature. Natural History Press, Garden City, New York.
- Meydan K. (2020). Determination of ecoturism potential with ecos method in Kastamonu provincial borders of Küre Mountains National Park. Kastamonu University Graduate School of Natural and Applied Sciences Department of Landscape Architecture Masters Thesis, Kastamonu.
- Moeljad A.S. (2015). Eco-tourism development strategy Baluran National Park in the Regency of Situbondo, East Java, Indonesia. *IJERE*, **4**(4), 185–195.
- Nahuelhual L., Carmona A., Lozada P., Jaramilloc A., and Aguayod M. (2013). Mapping recreation and ecotourism as a cultural ecosystem service: An application at the local level in Southern Chile. *Applied Geography*, **40**, 71–82. http://doi.org/10.1016/j.apgeog.2012.12.004.
- Neth B. (2008). Ecotourism as a tool for sustainable rural community development and natural resources management in the Tonle Sap Biosphere Reserve. Kassel: Kassel University Press. p. 277.
- Ortiz-Guerrero C.E. (2013). The new regionalism: policy implications for rural regions. *Cuadernos de Desarrollo Rural*, **10**(70), 47–67.
- Poyyamoli G. (2018). Ecotourism policy in India: rhetoric and reality. *Grassroots Journal of Natural Resources*, **1**(1), 46–61. http://dx.doi.org/10.33002/nr2581.6853.01015.
- Rahman A.A. (2014). Ecotourism opportunity spectrum (ECOS): a preliminary study on Lata Kijang Recreational Forest. Siri Kepelbagain Biologi Hutan Hutan Gunung Besar Hantu, Negeri Sembilan, Pengurusan Hutan, Persikitran Fizikal dan Kepelbagaian Biologi, Malaysia: Jabatan Perhutanan Semenanjung, pp.63–69.

- Ramazani Gourbi B. (2010). The zonning of human bioclimatic comfort for ecotourism planning in Gilan, İran South Western of Caspian Sea. *Australian Journal of Basic and Applied Sciences*, **4**(8), 3690–3694. https://www.sid.ir/en/Journal/ViewPaper.aspx?ID=188571
- Roger C., and Bhatta K. (2013). Ecotourism planning and sustainable community development: theoretical perspectives for Nepal. *SAJTH*, **6**(1), 69–96.
- Rudianto P.A.A., Akbar Z.H., and Putri A. (2019). A strategic plan for developing the Banda Archipelago as an ecotourism and environmental conservation areas. *Journal Ilmu dan Teknologi Kelautan Tropis*, **11**(3), 697–711. https://doi.org/10.29244/jitkt.v11i3.23861.
- Saaty T.L. (2008). Decision making with the analytic hierarchy process. *International Journal of Services Sciences*, **1**(1), 83–98. http://dx.doi.org/10.1504/IJSSCI.2008.017590.
- Safarabadi A. (2016). Assessing ecotourism potential for sustainable development of coastal tourism in Qeshm Island, Iran. *European Journal of Geography*, **7**(4), 53–66.
- Salici A. (2018). Application of ecotourism opportunities spectrum method in ecotourism resources: a case study of Samandağ Coastal Areas in Southern Turkey. *Applied Ecology and Environmental Research*, **16**(3), 2701–2715. http://dx.doi.org/10.15666/aeer/1603_27012715.
- Sanır F. (2000). Glossary of Geography Terms. Ankara: Gazi Publications.
- Seifi F., and Janbaz Ghobadi G.R. (2017). The role of ecotourism potentials in ecological and environmental sustainable development of Miankaleh Protected Region. *Open Journal* of Geology, 7, 478–487. http://dx.doi.org/10.4236/ojg.2017. 74033.
- Suri L. (2018). Natural threshold assessment criteria in planning. *Istanbul Commerce University Journal of Science*, **17**(34), 47–67. https://dergipark.org.tr/tr/download/article-file/1195890.
- Şahin S. (2009). Human geography of Turkey. (Ed. S. Karabağ, S. Şahin), Human and Economic Geography of Turkey, Ankara: Gazi Publishing.
- Tekeli İ. (2016). As the urban-rural opposition disappears in the world and in Turkey, representation problems and strategy suggestions for settlements. Ankara: İdealkent Publishing.
- Telfer D., and Sharpley R. (2008). Tourism and Development in the Developing World. London: Routledge.
- TIES. (2015). What is ecotourism The International Ecotourism Society. https://ecotourism.org/what-is-ecotourism/.
- Topay M. (2003). A research on the evaluation of landscape features of Bartin-Uluyayla with respect to recreation-tourism uses. Ankara University Graduate School of Natural and Applied Sciences Department of Landscape Architecture Doctoral Thesis, Ankara.
- Tran L., and Walter P. (2013). Ecotourism, gender and development in Northern Vietnam. *Annals of Tourism Research*, **44**, 116–130. http://dx.doi.org/10.1016/j.annals. 2013.09.005
- Tümertekin E., and Özgüç, N. (2015). Human geography: human culture space. İstanbul: Çantay Publishing.
- Türker, N. (2013). Evaluation of Western Black Sea Region's ecotourism resources and an ecotourism route proposal. *International Journal of Social Science Studies*, **6**(4), 1093–1128.
- Ullah, K.M., and Hafiz R. (2014). Finding suitable locations for ecotourism development in Cox's Bazar using geographical

- information system and analytical hierarchy process. *Geocarto International*, **29**(3), 256–267. https://doi.org/10.1080/10106049.2012.760005.
- Uzun O., İlke F., Çetinkaya G., Erduran F., and Açıksöz S. (2010). Konya, Bozkır Seydişehir-Ahırlı-Yalıhüyük districts and Suğla Lake location Landscape Management, Conservation and Planning. TC Ministry of Forestry and Waterworks General Directorate of Nature Protection and National Parks, Laser Offset, p. 175.
- Uzun O., Müderrisoğlu H., Demir Z., Kaya L.G., Gültekin P., and Gündüz S. (2015). Yeşilirmak Basin landscape atlas project. Ministry of Forestry and Water Affairs, General Directorate of Nature Conservation and National Parks, Ankara. https://dx.doi.org/10.14744/planlama.2018. 96967.
- Yenigül S.B. (2017). New approaches in rural development policies and the effects of these approaches on Turkey's rural development policies. *Planlama*, **27**, 1,16–25. http://doi.org/10.14744/planlama.2016.47450.
- Yiğit M. (2020). Evaluation of Giresun's ecotourism potential: proposal for an ecotourism route for sustainable tourism. Karabük University Department of Tourism Management Masters Thesis, Karabük.
- Yüksel A., Meral A., Demir Y., and Eroğlu E. (2020).

 Microcatchment Scale Landscape Evaluation in Capakcur

 Microcatchment. *Turkish Journal of Agricultural and Natural Sciences*, **7**, 1, 16–26.

 https://doi.org/10.30910/turkjans.679893.
- Zaman M. (2010). Settlement geography. (Edit: C. Şahin) General Human and Economic Geography. Ankara: Gündüz Education and Publishing.